

Prepared by:



Level 1, 289 Murray Street Perth, WA, Australia Tel. +61 8 9227 9313

Prepared for:

Town of Victoria Park 99 Shepperton Road, Victoria Park Western Australia 6100

Consultant Team:

Leisure Consultancy Services: A Balanced View (ABV)

©PLACE Laboratory
This document has been prepared by PLACE Laboratory on behalf of the Town of Victoria Park

Document Control

NAME OF PROJECT	Higgins Park and Playfield Reserve Master Plan
DOCUMENT REFERENCE	P:\2005 Higgins Park Master Plan\04 Drawings & Reports\A-Site\ Adobe Sheets
PROJECT NUMBER	2005
PROJECT TEAM	Anna Chauvel, Walter Van Der Loo, Tom Lucey and Cara Sealey

REVISION	DATE ISSUED	PREPARED BY	APPROVED BY	DATE APPROVED
-	03-08-2020	Tom Lucey + Tim Delany	Walter Van Der Loo	03-08-2020
А	20-08-2020	Cara Sealey	Walter Van Der Loo	20-08-2020

CONTENTS

1. INTRODUCTION

Introdu	uction		4

2. WORKSHOP 3 SUMMARY

Table 1	6
Table 2	7
Table 3	8
Table 4	9
Table 5	10
Table 6	11

PART 1 INTRODUCTION

BACKGROUND INTRODUCTION

On 24 June 2020 the Higgins Park and Playfield Reserve Master Plan Design Reference Group (DRG) where invited to attend workshop 3 that was facilititated by the Town Victoria Park and project consultants, PLACE Laboratory and A Balanced View. The workshop particiants were task with producing spatial plans in a board game style activity that considered the location of key communty use infrastructure which included the following items;

- / Small junior Playspace (X1)
- / All ages inclusive community Playspace (X1)
- / Small scale Beginner/intermediate skate elements (x 2)
- / Small scale mountain bike/BMX skills area (x 1)
- / Increase tree shade (tree symbol X20)
- / Tree removal (x10)
- / BBQ (X2)
- / Picnic table (x 6)
- / Shelter (small, medium or large) (x8)
- / Park bench (x 4)
- / Informal seating (x 4)
- / Bike repair station (X1)
- / Fitness equipment (X10)
- / Artwork (X2)
- / Public toilet (small) (x1)
- / Formal (sealed surface) parking (1 icon = x10 bays)
- / Retaining walls (coloured string)
- / Path network (coloured string)
- / Re-vegetation/planting bed (drawn on base plan with texta)

The DRG were then asked to present their findings to the group. These findings are provided as a summary within the following pages.





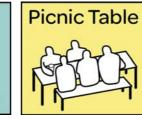
Sealed Car

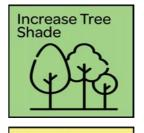


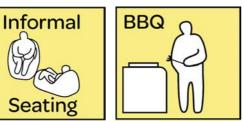
All Ages Inclusive Community

Playspace

























Above: boardgame instructions were presented to participants as part of Workshop 3

PART 2 WORKSHOP 3 SUMMARY

- Ring path and bisecting one
- Multiple entry points
- Shaded formal + informal seating around the area
- Community play/picnic at playfield reserve
- RSL possible cafe
- 'Green up' the existing revegetation area
- Small playground on Higgins Park for juniors (while siblings playing sport)



HIGGINS PARK AND PLAYFIELD RESERVE MASTER PLAN - WORKSHOP 3 SUMMARY



Table 1 -Option 1



Table 1 -Option 3

- / Grand entry area around RSL
- / Steep embankment play and exercise (tennis embankment) view across courts
- / Wheel chair accessible path circuit
- / Look out and over sports surfaces from clubhouse (2 storey)



Table 2 - Option 2 *No response entered



Table 2 -Option 1



Table 2 -Option 3

- / Safety issue between Aussie rules and Hockey
- / Amenities around the sports fields 'spread out'
- / Formalise Creaton St parking on verge
- / 'Things around the paths' create interest along the way



Table 3 - Option 2 *No response entered



Table 3 -Option 1



Table 3 -Option 3

- / Inclusive of all abilities, including senior citizens
- / Accessible 'get into the park from all around'
- / Spread fitness out around the edge
- / Keep trees next to tennis (kids climbing)
- / Playfield St eg Curtin Shared space
- / Playfield Reserve incorporate community and cultural space (including RSL)
- / Netball rings near existing small playground
- / Add many more trees



Table 4 - Option 2



Table 4 -Option 1



Table 4 -Option 3 * No response entered

- / Tennis 'bank' node (Close Fred Bell Parade)
- / Connect RSL
- / Rivitalise the nature trails (tidy up)
- / Playfield Reserve community use including hardcourt/ junior skate
- / Make Playfield Street one way + parking
- / More centralised clubrooms (will require tree removal)





Table 5 -Option 1



Table 5 -Option 3

- / Close Playfield Street, add more parking
- / Maintain Fred Bell Parade
- / Shared path circuit
- / Playfield Reserve activation to interact with existing & strengthen
- / More facilities on tennis embankment



HIGGINS PARK AND PLAYFIELD RESERVE MASTER PLAN - WORKSHOP 3 SUMMARY



Table 6 -Option 1



Table 6 -Option 3