

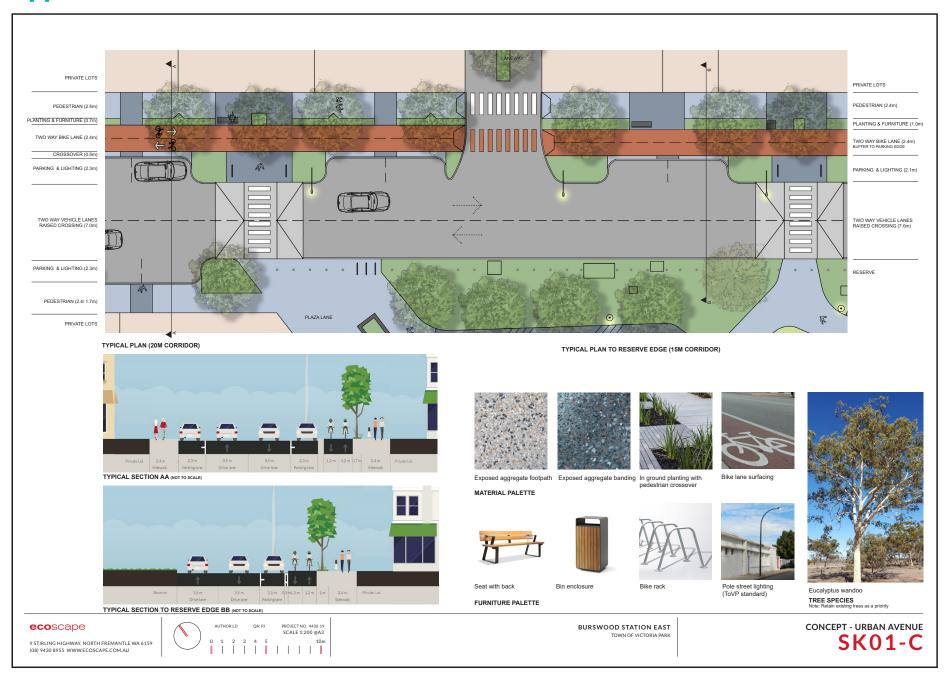
## Appendix 2

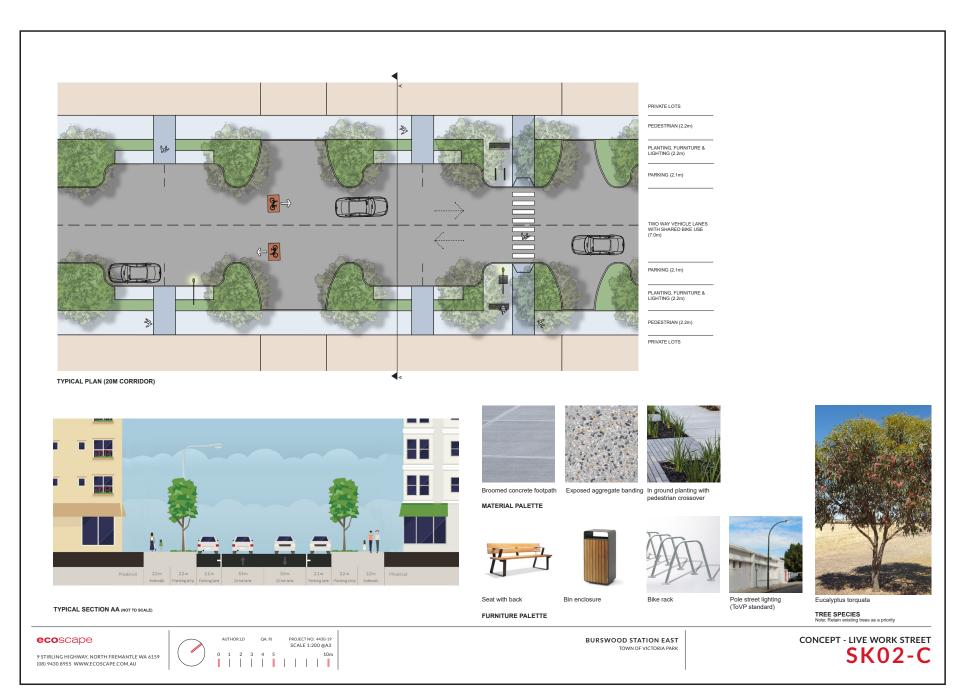
DESIGN CONCEPTS FOR PUBLIC REALM UPGRADES

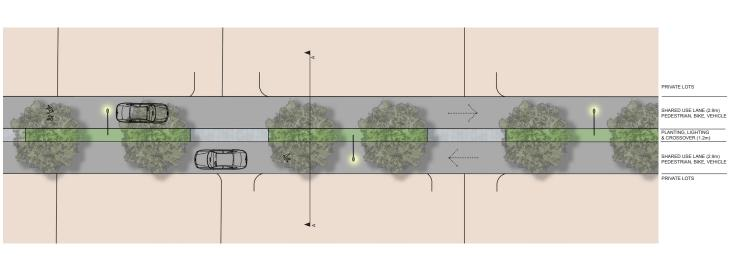


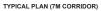


## **Appendix 2**











TYPICAL SECTION AA (NOT TO SCALE)



Unit Paving

Flush kerb edging



Pole street lighting (ToVP standard) FURNITURE PALETTE



Callistemon viminallis "Kings Park Special"

TREE SPECIES

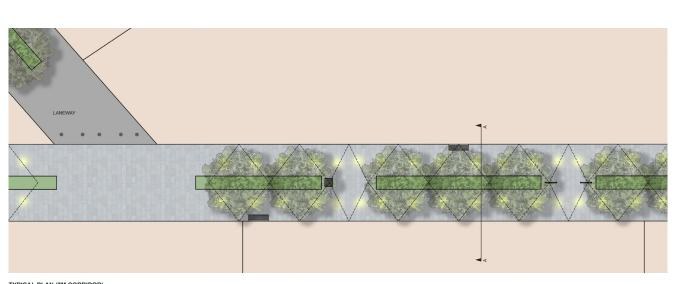
**eco**scape

9 STIRLING HIGHWAY, NORTH FREMANTLE WA 6159 (08) 9430 8955 WWW.ECOSCAPE.COM.AU

PROJECT NO: 4430-19 SCALE 1:200 @A3

BURSWOOD STATION EAST

SK03-C



PRIVATE LOTS

SHARED USE PATH (2.9m) PEDESTRIAN, BIKE AND FURNITURE

AUTHORISED VEHICLE ACCESS AS REQUIRED

SHARED USE PATH (2.9m) PEDESTRIAN, BIKE AND FURNITURE

AUTHORISED VEHICLE ACCESS AS REQUIRED

PRIVATE LOTS

TYPICAL PLAN (7M CORRIDOR)



MATERIAL PALETTE

Unit Paving

Seat with back

FURNITURE PALETTE



Bin enclosure



Collapsible bollard







Catenary lighting

STREET TREE SPECIES

TYPICAL SECTION AA (NOT TO SCALE)

**eco**scape

9 STIRLING HIGHWAY, NORTH FREMANTLE WA 6159 (08) 9430 8955 WWW.ECOSCAPE.COM.AU



BURSWOOD STATION EAST

Bike rack

CONCEPT - COMMUNITY CONNECTOR LANE **SK04-C** 





Water sensitive urban design principles

PRECEDENT IMAGERY



Plaza laneway feature lighting



Open active space including basketball



Raised plant beds and seating walls



Terrace edge seating opportunities



Open turf area with planted edges and mature trees



Tree - Banksia attenuata

NATIVE PLANT SPECIES



Tree - Eucalyptus marginata



Grasses - Patersonia occidentalis



Shrub - Hypocalymma robustum



Shrub - Beaufortia elegans



Ground cover - Kennedia prostrata

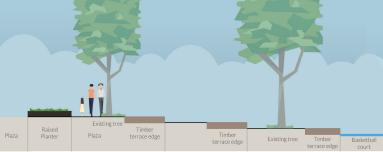


Ground cover - Hemiandra pungens



SECTION AA (NOT TO SCALE)

9 STIRLING HIGHWAY, NORTH FREMANTLE WA 6159 (08) 9430 8955 WWW.ECOSCAPE.COM.AU JJTHOR:LD QA: PJ PROJECT NO: 4430-19



SECTION BB (NOT TO SCALE)

BURSWOOD STATION EAST TOWN OF VICTORIA PARK PLAZA LANE & STILES GRIFFITHS RESERVE SECTION & IMAGERY SKO6-C